

India Meteorological Department (Ministry of Earth Sciences)

BULLETIN NO.: 14 (BOB/01/2022)

TIME OF ISSUE: 2010 HOURS IST

DATED: 05.03.2022

FROM: INDIA METEOROLOGICAL DEPARTMENT (FAX NO. 24643965/24699216/24623220)

TO: CONTROL ROOM, NDM, MINISTRY OF HOME AFFAIRS (FAX.NO. 23093750) CONTROL ROOM NDMA (FAX.NO. 26701729) CABINET SECRETARIAT (FAX.NO.23012284, 23018638) PS TO HON'BLE MINISTER FOR S & T AND EARTH SCIENCES (FAX NO.23316745) SECRETARY, MOES (FA X NO. 24629777) H.Q. (INTEGRATED DEFENCE STAFF AND CDS) (FAX NO. 23005137/23005147) **DIRECTOR GENERAL, DOORDARSHAN (23385843)** DIRECTOR GENERAL, AIR (23421105, 23421219) PIB MOES (FAX NO. 23389042) UNI (FAX NO. 23355841) D.G. NATIONAL DISASTER RESPONSE FORCE (NDRF) (FAX NO. 26105912, 2436 3260) DIRECTOR, PUNCTUALITY, INDIAN RAILWAYS (FAX NO. 23388503) ADMINISTRATOR, ANDAMAN & NICOBAR ISLANDS (FAX NO. 03192-232656) CHIEF SECRETARY, TAMIL NADU (FAX NO 044-25672304) CHIEF SECRETARY, PUDUCHERRY (FAX NO 0413-2337575) CHIEF SECRETARY, ANDHRA PRADESH (FAX NO. 0863-2441029, 08645-246600) CHIEF SECRETARY, ODISHA (FAX NO. 0674-2536660) CHIEF SECRETARY, WEST BENGAL (FAX NO. 033-22144328) CHIEF SECRETARY, KERALA (FAX NO 0471-2327176)

Sub: Deep Depression over southwest Bay of Bengal

The Deep Depression over southwest Bay of Bengal remained practically stationary and lay centered at 1730 hrs IST of 5th March 2022, over the same region near latitude 11.7°N and longitude 82.5°E, about 370 km north-northeast of Trincomalee (Sri Lanka), 320km east-northeast of Nagappattinam (Tamil Nadu), 290 km east of Puducherry (Tamil Nadu) and about 270 km east-southeast of Chennai (Tamil Nadu).

It is likely to move west-southwestwards towards north Tamil Nadu Coast and weaken gradually into a depression during next 12 hours and into a well marked low pressure area during subsequent 24 hours.

| Date | e/Time(IST) | | Position (Lat. ⁰N/ long. ⁰E) | Maximum sustained surface wind speed (kmph) | Category of cyclonic disturbance |
|------|-------------|----|---------------------------------|--|-------------------------------------|
| 05. | .03.22/1730 | 00 | 11.7/82.5 | 50-60 gusting to 70 | Deep Depression |
| 06. | .03.22/0530 | 12 | 11.6/82.1 | 45-55 gusting to 65 | Depression |
| 06. | .03.22/1730 | 24 | 11.4/81.7 | 40-50 gusting to 60 | Depression |
| 07. | .03.22/0530 | 36 | 10.9/81.0 | 30-40 gusting to 50 | Well Marked Low Pressure Area |

Forecast track and intensity are given in the following table:

<u>Warnings:</u>

(i) Rainfall (warning graphics enclosed)

5th March– Light to moderate rainfall/thundershower at isolated likely over north coastal Tamil Nadu, Puducherry & Karaikal.

6th March – Light to moderate rainfall/thundershower at few places with heavy rainfall at isolated places is very likely over north coastal Tamil Nadu, Puducherry & Karaikal. Light to

moderate rainfall/thunder shower at isolated places is very likely over south coastal Andhra Pradesh and Rayalaseema.

7th **March:** Light to moderate rainfall/thundershower at many places with heavy to very heavy rainfall at isolated places is very likely over coastal Tamil Nadu, Puducherry & Karaikal. Light to moderate rainfall/thunder shower with heavy falls at isolated places is very likely over south coastal Andhra Pradesh and Rayalaseema.

(ii) Wind warning

Squally winds speed reaching 50-60 kmph gusting to 70 kmph would prevail over Southwest & adjoining Westcentral Bay of Bengal, Gulf of Mannar and along & off north Tamil Nadu, Puducherry & South Andhra Pradesh coasts till 6th morning. The wind speed would decrease gradually becoming 45-55 kmph gusting to 65 kmph over the same region from 6th morning onwards and would further decrease becoming 40-50 kmph gusting to 60 kmph over the same region from 6th evening onwards. It will further reduce becoming 30-40kmph gusting to 50 kmph over the same region from 7th March morning onwards and decrease thereafter.

(iii) Sea condition

Sea condition will be rough to very rough over Southwest & adjoining Westcentral Bay of Bengal, Gulf of Mannar and Comorin area and along & off Tamil Nadu, Puducherry & south Andhra Pradesh coasts till 7th March morning.

(iv) Fishermen Warning (Graphics enclosed)

Fishermen are advised not to venture into Southwest & adjoining Westcentral Bay of Bengal, Gulf of Mannar, Comorin area and along & off Tamil Nadu, Puducherry and south Andhra Pradesh coasts till 7th March morning.

(v) EXPECTED IMPACT & ACTION SUGGESTED due to heavy to very heavy rain over coastal Tamil Nadu, Puducherry & Karaikal and adjoining areas of south coastal Andhra Pradesh and Rayalaseema during 6th -7th March.

A. Impact Expected

- > Localized Flooding of roads, inundation and water logging in low lying areas.
- Occasional reduction in visibility due to heavy rainfall.
- Disruption of traffic in major cities due to water logging in roads leading to increased travel time.
- Minor damage to kutcha roads.
- > Possibilities of damage to vulnerable structure.
- Localized Landslides/Mudslides
- Damage to horticulture and standing crops in some areas due to squally wind and inundation.

B. Action Suggested

- > Check for traffic congestion on your route before leaving for your destination.
- > Follow any traffic advisories that are issued in this regard.
- > Avoid going to areas that face the water logging problems often.
- Avoid staying in vulnerable structure.

The next bulletin will be issued at 0230 hrs IST of the 06th March, 2022.

(DR RK JENAMANI)

Scientist-F, RSMC, New Delhi

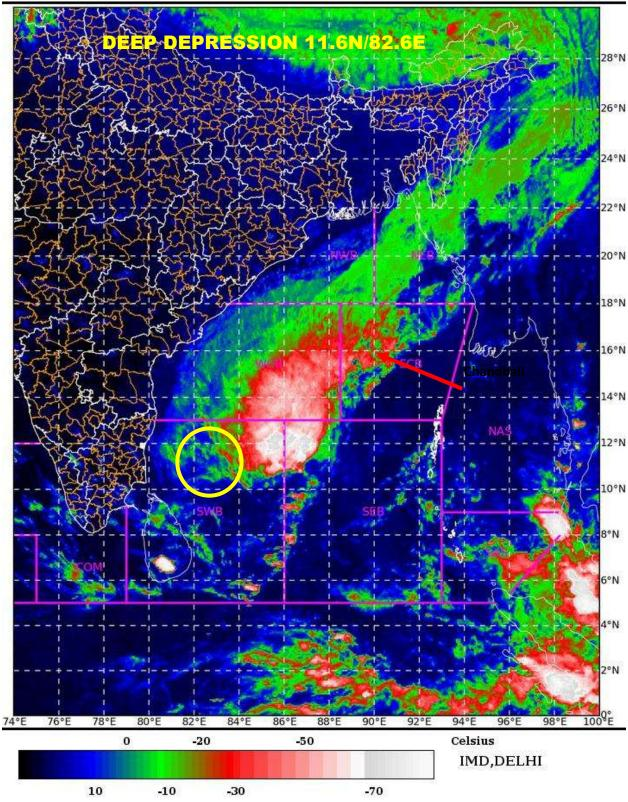
Copy to: ACWC Kolkata/ ACWC Chennai/ CWC Bhubaneswar/CWC Thiruvanathapuram/MC Amravati/MO Port Blair

SAT : INSAT-3D IMG IMG_TIR1_TEMP 10.8 um

05-03-2022/(1200 to 1226) GMT 05-03-2022/(1730 to 1756) IST



L1C Mercator





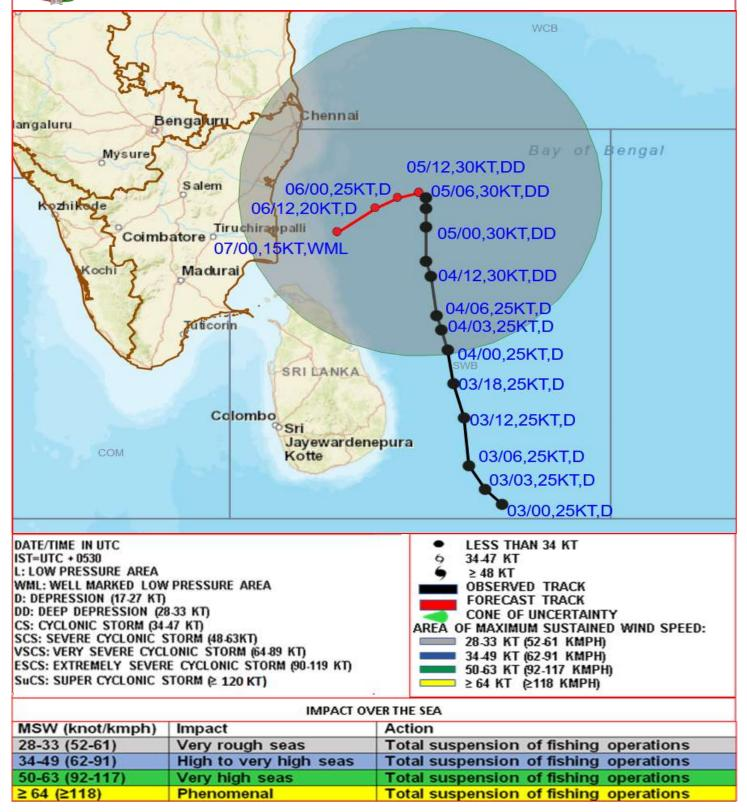
OBSERVED AND FORECAST TRACK ALONGWITH CONE OF UNCERTAINTY OF DEEP DEPRESSION OVER SOUTHWEST BAY OF BENGAL BASED ON 1200 UTC OF 5th MARCH, 2022

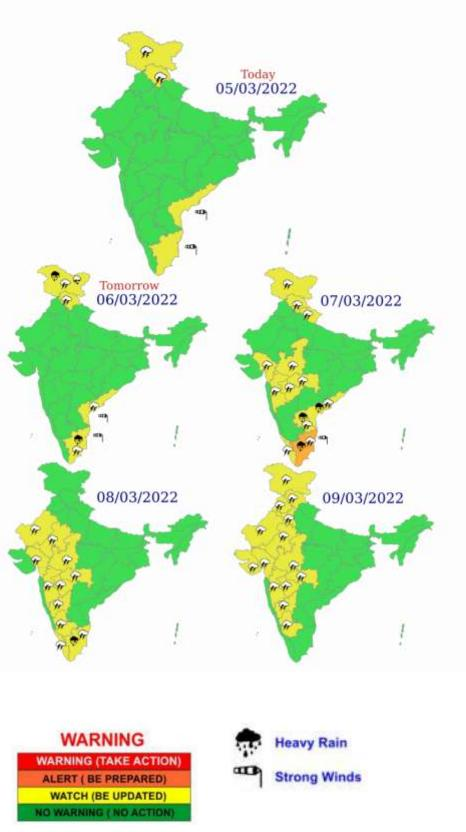
| · · · · · · · · · · · · · · · · · · · | in a | | | | |
|--|--|--------------------------------|--|--|--|
| langaluru | Bengaluru Chennai | | | | |
| Mysur | star 1 | Bay of Bengal | | | |
| Rezhikode | Salem 06/00,25KT,D 06/12,20KT,D | 05/12,30KT,DD 05/06,30KT,DD | | | |
| the star | mbatore Tiruchirap alli | 05/00,30KT,DD | | | |
| 164 | 07/00,15KT,WML | 04/18,30KT,DD | | | |
| Kochi | Madurai | •04/12,30KT,DD | | | |
| 57 | | 04/06,25KT,D | | | |
| 13 | Taticorin | 04/03,25KT,D | | | |
| X | SRILANKA | 04/00,25KT,D | | | |
| | A A A A A A A A A A A A A A A A A A A | 9 03/18,25KT,D | | | |
| сом | Cclombo Sri Jayewardenepura Kotte | 03/12,25KT,D 03/06,25KT,D | | | |
| | and the second | 03/03,25KT,D | | | |
| | | 0 3/00,25KT,D | | | |
| ATE/TIME IN UTC | | - | | | |
| T=UTC + 0530 | - | LESS THAN 34 KT | | | |
| LOW PRESSURE ARE ML: WELL MARKED L | OW PRESSURE AREA | 2 34.47 KT | | | |
| DEPRESSION (17-27): DEEP DEPRESSION | | | | | |
| S: CYCLONIC STORM | (34-47 KT) | OBSERVED TRACK | | | |
| CS: SEVERE CYCLONI SCS: VERY SEVERE C | C STORM (48-63KT) YCLONIC STORM (64-89 KT) | FORECAST TRACK | | | |
| | VERE CYCLONIC STORM (90-119 KT) | CONE OF UNCERTAINTY | | | |
| | DISTANCE(KM) AND DIRECTION FROM STATIONS | | | | |
| STATIONS | 05.03.22/1200 | 06.03.22/1200 | | | |
| TRINCOMALEE | 370.NNE | 320.N | | | |

| | , == | | |
|--------------|---------|---------|--|
| TRINCOMALEE | 370,NNE | 320,N | |
| NAGAPATTINAM | 310,ENE | 210,ENE | |
| PUDUCHERRY | 290,E | 210,ESE | |
| CHENNAI | 270,SE | 300,SSE | |

| Forecast distance (km) and direction of the centre of system from nearest 5 coastal stations | | | | | | | | |
|--|---------------------|-------------|-----------------|-------------|--------------|--|--|--|
| Forecast | Station 1 Station 2 | | Station 3 | Station 4 | Station 5 | | | |
| Date/Time | | | | | | | | |
| 05.03.22/1200 | Pudupattina | Ennore | Minambakkam | Kalapet | Kottakuppam | | | |
| 05.03.22/1200 | m (270,ESE) | (280,SE) | (290,ESE) | (290,E) | (290,E) | | | |
| 06.03.22/0000 | Ennore | Minambakka | Kalapet (250,E) | Kottakuppam | Puducherry | | | |
| 00.03.22/0000 | (230,SE) | m (250,SE) | Kalapet (250,L) | (250,E) | (250,E) | | | |
| 06.03.22/1200 | Minambakka | Kalapet | Kottakuppam | Puducherry | Nungambakkam | | | |
| 00.03.22/1200 | m (210,SE) | (210,ESE) | (210,ESE) | (210,ESE) | (210,SE) | | | |
| 07.03.22/0000 | Kalapet | Kottakuppam | Puducherry | Nungambakka | Kattupalli | | | |
| 07.03.22/0000 | (130,SE) | (130,SE) | (130,SE) | m (130,SSE) | (140,SSE) | | | |

N:NORTH, NNE:NORTH-NORTHEAST, NE:NORTHEAST, ENE:EAST-NORTHEAST, E:EAST, SE:SOUTHEAST, SSE:SOUTH-SOUTHEAST, S:SOUTH, SSW:SOUTH-SOUTHWEST, SW:SOUTHWEST, WSW:WEST-SOUTHWEST, W:WEST, WNW:WEST-NORTHWEST, NW:NORTHWEST, NNW:NORTH-NORTHWEST OBSERVED AND FORECAST TRACK ALONGWITH QUADRANT WIND DISTRIBUTION OF DEEP DEPRESSION OVER SOUTHWEST BAY OF BENGAL BASED ON 1200 UTC OF 5th MARCH, 2022



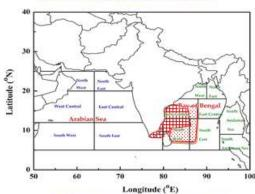


Fishermen Warning for North Indian Ocean

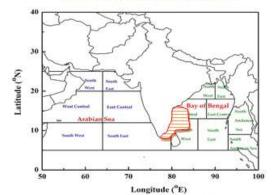
INDIA METEOROLOGICAL DEPARTMENT FISHERMAN WARNING FOR BAY OF BENGAL AND ARABIAN SEA

DAY-1:05.03.2022/0600 UTC TO 06.03.2022/0600 UTC

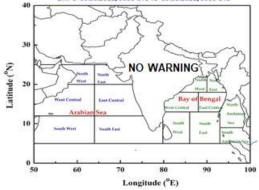
DAY-2:06.03.2022/0600 UTC TO 07.03.2022'/0600 UTC

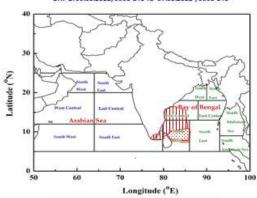


DAY-3-:07.03.2022/0600 UTC TO 08.03.2022/0600 UTC

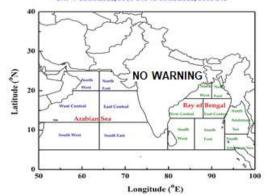


DAY-5 09.03.2022/0600 UTC TO 09.03.2022/0600 UTC





DAY-4 08.03.2022/0600 UTC TO 09.03.2022/0600 UTC



AREA UNDER FISHERMEN WARNING 35-45 KMPH GUSTING TO 55 KMPH (STRONG WIND) 40-50 KMPH GUSTING TO 60 KMPH (STRONG WIND) 45-55 KMPH GUSTING TO 65 KMPH 50-60 KMPH GUSTING TO 80 KMPH 55-65 KMPH GUSTING TO 75 KMPH